

# CENTRAL — AIRLINES —

...into the picture comes CENTRAL AIRLINES as America's most "connectingest" airline. From the CENTRAL aerea you now have MORE added conveniences because of greater connections to the world over.


YOURS  
*"In Time"*



*"Flying Your Way Every Day"*

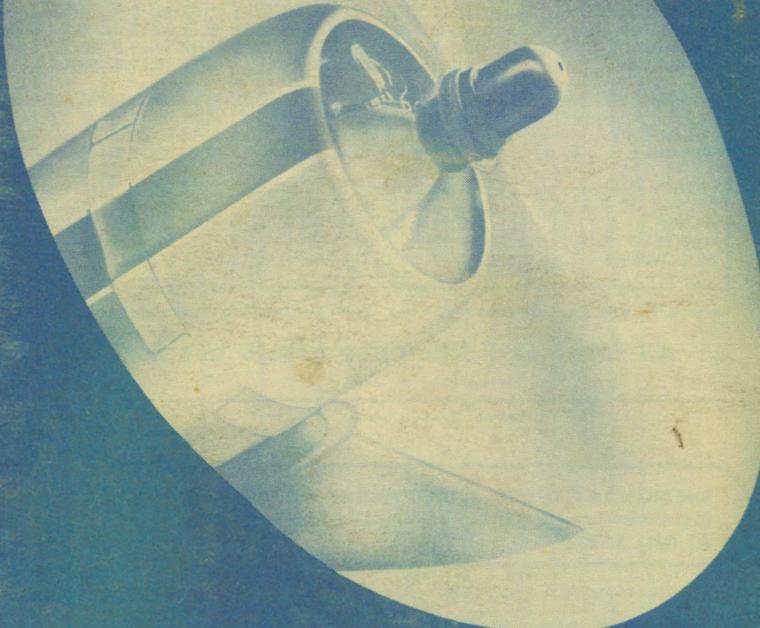
EFFECTIVE FEBRUARY 1, 1952

34-  
**FIGURE IT OUT - IT ALL ADDS UP**



CENTRAL AIRLINES' 5-Day Round Trip \$\$\$aves you Money—when your round trip via Central Airlines begins and ends within any five-day period. Ask about it your next trip.

**CENTRAL**  
 AIRLINES



... into the picture comes CENTRAL AIRLINES as America's most "connectingest" airline. From the CENTRAL aerea you now have MORE added conveniences because of greater connections to the world over.

**YOURS**  
*"In Time"*



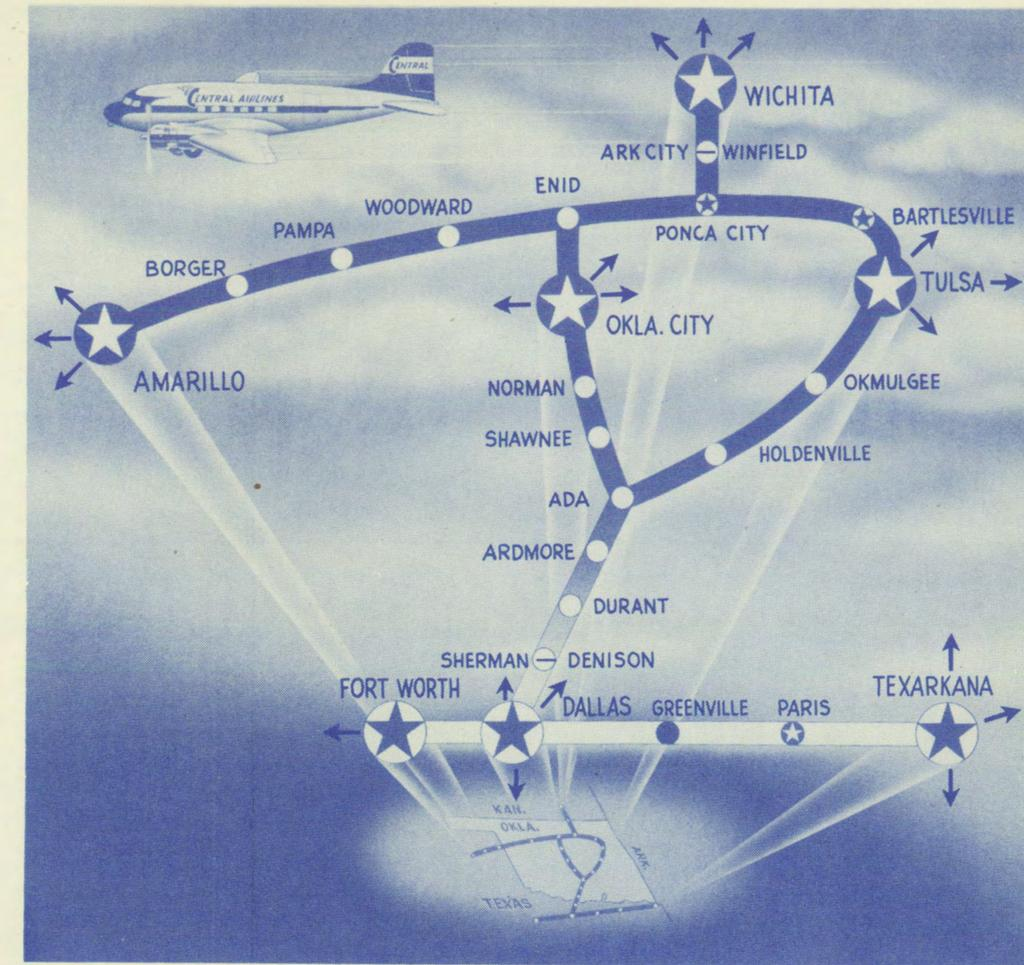
*"Flying Your Way Every Day"*

EFFECTIVE FEBRUARY 1, 1952



**MORE FOR YOU**  
*In '52*

**9**



**CONNECTING TERMINALS**

(AMARILLO, BARTLESVILLE, DALLAS-FORT WORTH, WICHITA, OKLAHOMA CITY, TEXARKANA, TULSA, PARIS, PONCA CITY)

*With Convenient Connections To*

**MAJOR SCHEDULED AIR CARRIERS**

(AMERICAN, BRANIFF, CONTINENTAL, DELTA, MID-CONTINENT, OZARK, PIONEER, TRANS-TEXAS, TWA)

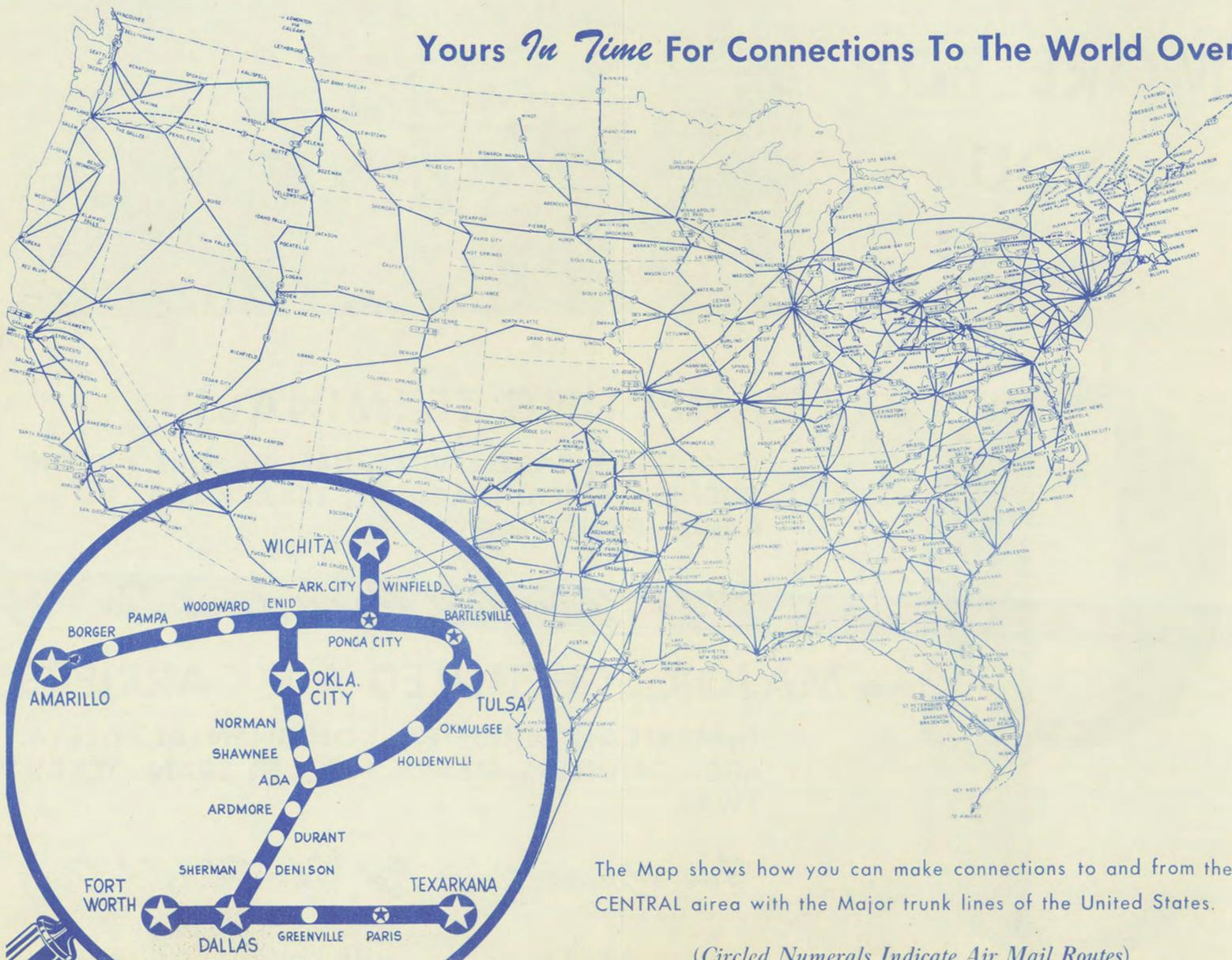
*For Connections To The World Over*

**Check Any Connection with Your Central Agent**

# INDEX OF CITIES

FOR SERVICE TO AND FROM:	CHECK TABLE:	FOR SERVICE TO AND FROM:	CHECK TABLE:	FOR SERVICE TO AND FROM:	CHECK TABLE:	FOR SERVICE TO AND FROM:	CHECK TABLE:
ADA, Oklahoma	A,B,C,E	DAYTON, Ohio	B	MONTERREY, Mexico	C	ROCHESTER, New York	D
ALBUQUERQUE, New Mexico	E	DENVER, Colorado	D	MONTREAL, Quebec	D	SAINT LOUIS, Missouri	B
AMARILLO, Texas	A,B,C,E	DES MOINES, Iowa	B	NASHVILLE, Tennessee	D	SAINT PAUL, Minnesota	B
ARDMORE, Oklahoma	A,B,C,E	DETROIT, Michigan	D	NEW ORLEANS, Louisiana	C	SAN ANTONIO, Texas	C
ARKANSAS CITY, Kansas	A,B,C,E	DURANT, Oklahoma	A,B,C,E	NEW YORK, New York	D	SAN DIEGO, California	E
ATLANTA, Georgia	C	EL PASO, Texas	E	NORFOLK, Virginia	D	SAN FRANCISCO, California	E
ATLANTIC CITY, New Jersey	D	ENID, Oklahoma	A,B,C,E	NORMAN, Oklahoma	A,B,C,E	SEATTLE, Washington	E
AUSTIN, Texas	C	FORT WORTH, Texas	A,B,C,E	OAKLAND, California	E	SHAWNEE, Oklahoma	A,B,C,E
BALTIMORE, Maryland	D	GREENVILLE, Texas	A,C	OKLAHOMA CITY, Okla.	A,B,C,E	SHREVEPORT, Louisiana	C
BARTLESVILLE, Oklahoma	A,B,C,E	HOLDENVILLE, Oklahoma	A,B,C,E	OKMULGEE, Oklahoma	A,B,C,E	SPRINGFIELD, Missouri	B
BIRMINGHAM, Alabama	C	HONOLULU, T. H.	E	OMAHA, Nebraska	B	SYRACUSE, New York	D
BORGER, Texas	A,B,C,E	HOUSTON, Texas	C	PAMPA, Texas	A,B,C,E	TAMPA, Florida	C
BOSTON, Massachusetts	D	INDIANAPOLIS, Indiana	B	PARIS, Texas	A,C	TEXARKANA, Arkansas	A,C
BUFFALO, New York	D	JOPLIN, Missouri	B	PHILADELPHIA, Pennsylvania	A	TOPEKA, Kansas	C
CHARLOTTE, North Carolina	D	KANSAS CITY, Missouri	B	PHOENIX, Arizona	D	TORONTO, Ontario	B
CHICAGO, Illinois	D	LONGVIEW, Texas	C	PITTSBURGH, Pennsylvania	D	TUCSON, Arizona	E
CLEVELAND, Ohio	B	LOS ANGELES, California	E	PONCA CITY, Oklahoma	A,B,C,E	TULSA, Oklahoma	A,B,C,E
COFFEYVILLE, Kansas	B	MEMPHIS, Tennessee	D	PORTLAND, Oregon	E	TYLER, Texas	C
COLORADO SPRINGS, Colo.	B	MEXICO CITY, D. F.	C	PROVIDENCE, Rhode Island	D	WASHINGTON, D. C.	D
COLUMBUS, Ohio	B	MIAMI, Florida	C	PUEBLO, Colorado	D	WICHITA, Kansas	A,B,C,E
CORPUS CHRISTI, Texas	C	MILWAUKEE, Wisconsin	B	RICHMOND, Virginia	E	WINFIELD, Kansas	A,B,C,E
DALLAS, Texas	A,B,C,E	MINNEAPOLIS, Minnesota	B	ROCHESTER, Minnesota	B	WOODWARD, Oklahoma	A,B,C,E

## Yours In Time For Connections To The World Over



The Map shows how you can make connections to and from the CENTRAL area with the Major trunk lines of the United States.

(Circled Numerals Indicate Air Mail Routes)

# TABLE A

Daily Ex. Sun. 31	Daily Ex. Sun. 1	Sun. Only 301	Daily 23	Daily 3	Daily 33	Daily 43	Read Down	EFFECTIVE FEBRUARY 1, 1952	Read Up	Daily Ex. Sun. 32	Daily 42	Daily Ex. Sun. 2	Sun. Only 324	Daily Ex. Sun. 24	Sun. Only 302	Daily Ex. Sat. 44	Daily 4	Daily 34
AM	AM	AM	PM	PM	PM	PM	Lv	FLY CENTRAL TO	Ar	PM	AM	PM	PM	PM	PM	PM	PM	AM
								WICHITA, KANSAS*										
								ARKANSAS CITY - WINFIELD, KANSAS										
								ARKANSAS CITY - WINFIELD, KANSAS										
								AMARILLO, TEXAS*										
								BORGER, TEXAS*										
								BORGER, TEXAS*										
								PAMPA, TEXAS										
								PAMPA, TEXAS										
								WOODWARD, OKLAHOMA										
								WOODWARD, OKLAHOMA										
								ENID, OKLAHOMA*										
								ENID, OKLAHOMA*										
								TULSA, OKLAHOMA*										
								TULSA, OKLAHOMA*										
								BARTLESVILLE, OKLAHOMA*										
								BARTLESVILLE, OKLAHOMA*										
								PONCA CITY, OKLAHOMA										
								PONCA CITY, OKLAHOMA										
								ENID, OKLAHOMA*										
								ENID, OKLAHOMA*										
								BARTLESVILLE, OKLAHOMA*										
								BARTLESVILLE, OKLAHOMA*										
								TULSA, OKLAHOMA*										
								TULSA, OKLAHOMA*										
								OKMULGEE, OKLAHOMA										
								OKMULGEE, OKLAHOMA										
								HOLDENVILLE, OKLAHOMA										
								HOLDENVILLE, OKLAHOMA										
								OKLAHOMA CITY, OKLAHOMA*										
								OKLAHOMA CITY, OKLAHOMA*										
								NORMAN, OKLAHOMA*										
								NORMAN, OKLAHOMA*										
								SHAWNEE, OKLAHOMA										
								SHAWNEE, OKLAHOMA										
								ADA, OKLAHOMA										
								ADA, OKLAHOMA										
								ARDMORE, OKLAHOMA										
								ARDMORE, OKLAHOMA										
								DURANT, OKLAHOMA										
								DURANT, OKLAHOMA										
								TEXARKANA, TEXAS-ARKANSAS*										
								PARIS, TEXAS										
								PARIS, TEXAS										
								PARIS, TEXAS										
								GREENVILLE, TEXAS										
								GREENVILLE, TEXAS										
								DALLAS, TEXAS*										
								DALLAS, TEXAS*										
								DALLAS, TEXAS*										
								FORT WORTH, TEXAS*										

\* Car Rental Service Available—Contact Station Agent for full information. AM—Light Face. PM—Bold Face.

Daily Ex. Sun. 2	Sun. Only 302	Daily 4	Read Down	EFFECTIVE FEBRUARY 1, 1952	Read Up	Daily Ex. Sun. 1	Sun. Only 301	Daily 3
				OKLAHOMA CITY - ENID				
				OKLAHOMA CITY, OKLAHOMA*				
				ENID, OKLAHOMA*				

Daily Ex. Sun. 31	Daily Ex. Sun. 2	Sun. Only 302	Daily 33	Daily 4	Read Down	EFFECTIVE FEBRUARY 1, 1952	Read Up	Daily Ex. Sun. 1	Daily Ex. Sun. 32	Sun. Only 301	Daily 3	Daily 34
						ENID - PONCA CITY						
						ENID, OKLAHOMA*						
						PONCA CITY, OKLAHOMA						

## PASSENGER INFORMATION

Reservations may be made in advance. Passengers should be at the airport office at least 10 minutes before plane departure time.

**BAGGAGE ALLOWANCE**—40 pounds of baggage, including brief cases and hand luggage carried free on any trip. Charge for excess baggage is 1/2 of 1 per cent of one-way fare per pound. Minimum charge—25 cents.

**CHILDREN'S FARES**—A child under 2 years is carried free if he does not occupy a seat. Children between 2 and 12 pay 1/2 regular adult fare.

All Flights operated with 24 Passenger DC-3 equipment U. S. Inspected.

**SAVE Your Car GO By Air RENT a Car There**



# TABLE D

Flights To and From ALL Eastern Cities having Air Service are available through Chicago, Kansas City or St. Louis (Table B). For Connecting Services through these Points, Please Check with your Local Airline or Travel Agent.

# TABLE E

To Colorado and the West from the Central Area										From Colorado and the West to the Central Area									
AM	1a	31a	PM	PM	32a	PM	PM	PM	PM	Read Down	Effective 2-1-52	Read Up	42	2a	4	AM	PM	PM	PM
	7 19									Lv	WICHITA, KANSAS	Ar							
	7 42									Lv	ARKANSAS CITY-WINFIELD, KAN.	Ar							
	8 02									Lv	PONCA CITY, OKLAHOMA	Ar							
		8 35								Lv	BARTLESVILLE, OKLAHOMA	Ar							
										Ar	TULSA, OKLAHOMA	Lv							
										Lv	TULSA, OKLAHOMA	Ar	11 38						
										Lv	BARTLESVILLE, OKLAHOMA	Ar		1 28	9 49				
										Lv	PONCA CITY, OKLAHOMA	Ar		1 05	9 26				
										Lv	ENID, OKLAHOMA	Ar			8 56				
										Ar	OKLAHOMA CITY, OKLAHOMA	Lv							
										Lv	OKLAHOMA CITY, OKLAHOMA	Ar		11 26	7 33				
										Lv	WOODARD, OKLAHOMA	Ar							
										Lv	PAMPA, TEXAS	Ar							
										Lv	BORGER, TEXAS	Ar							
										Ar	AMARILLO, TEXAS	Lv							
										Lv	AMARILLO, TEXAS	Ar							
										Lv	NORMAN, OKLAHOMA	Ar		11 14					
										Lv	SHAWNEE, OKLAHOMA	Ar		10 55					
										Lv	OKMULGEE, OKLAHOMA	Ar							
										Lv	HOLDENVILLE, OKLAHOMA	Ar							
										Lv	ADA, OKLAHOMA	Ar							
										Lv	ARDMORE, OKLAHOMA	Ar							
										Lv	DURANT, OKLAHOMA	Ar							
										Lv	FORT WORTH, TEXAS	Ar							
										Ar	DALLAS, TEXAS	Lv							
										Lv	DALLAS, TEXAS	Ar	7 20	7 20					
										Ar	ALBUQUERQUE, NEW MEXICO	Lv			1 10				
										Lv	AMARILLO, TEXAS	Ar							
										Lv	PUEBLO, COLORADO	Ar							
										Ar	COLORADO SPRINGS, COLORADO	Lv							
										Lv	DENVER, COLORADO	Ar							
										Lv	EL PASO, TEXAS	Ar			1 30				
										Lv	TUCSON, ARIZONA	Ar			12 40				
										Lv	PHOENIX, ARIZONA	Ar			11 05				
										Lv	SAN DIEGO, CALIFORNIA	Ar			8 00				
										Lv	LOS ANGELES, CALIFORNIA	Ar			7 00				
										Lv	OAKLAND, CALIFORNIA	Ar			8 20				
										Lv	SAN FRANCISCO, CALIFORNIA	Ar			7 35				

AM—Light Face. PM—Bold Face. Connections available at San Francisco and Los Angeles to Portland, Seattle and Honolulu, T. H.  
 a—Daily except Sunday. b—Sunday Only. c—Daily except Saturday. A—American Airlines. B—Braniff Airways. C—Continental Airlines. T—Trans-World Airlines.

**BOOK NOW  
TO BE SURE  
OF RESERVATIONS**

**SAVE MONEY . . .  
BUY  
ROUND TRIPS**

**PLEASE  
"CHECK-IN"  
EARLY**

**DON'T  
BE A  
"NO-SHOW"**

## CENTRAL AIRLINES FARES AND INFORMATION

FARES -- One Way (Light Face) -- Round Trip (Dark Face) -- FARES

BETWEEN	ADA	AMARILLO	ARDMORE	ARKANSAS CITY	BARTLESVILLE	BORGER	DALLAS	DENISON	DURANT	ENID	FORT WORTH	GREENVILLE	HOLDENVILLE	OKLAHOMA CITY	OKMULGEE	PAMPA	PARIS	PONCA CITY	SHAWNEE	SHERMAN	TEXARKANA	TULSA	WICHITA	WINFIELD	WOODWARD
ADA	47.40	5.40	23.90	18.90	43.00	17.80	11.40	7.30	16.80	21.20	23.40	4.20	9.00	9.70	39.20	29.50	20.10	4.80	11.40	39.40	14.10	27.40	23.90	27.80	
AMARILLO	24.90	52.10	39.60	39.60	4.40	63.10	58.80	54.60	30.60	66.50	68.70	49.40	38.40	43.90	8.20	74.80	35.00	42.60	58.80	84.70	39.60	43.10	39.60	19.60	
ARDMORE	2.80	27.70		29.20	24.20	48.30	12.50	16.80	12.60	22.10	15.90	18.10	9.50	14.30	15.10	44.50	24.20	25.40	10.10	16.80	34.10	19.40	32.70	29.20	33.10
ARKANSAS CITY	12.55	20.80	15.35		10.40	35.20	39.70	31.10	9.00	43.10	45.30	24.80	19.10	35.30	3.80	19.10	35.30	3.80	19.10	35.30	61.20	15.00	4.00		20.00
BARTLESVILLE	9.90	20.80	12.70	5.45		38.20	35.90	30.30	26.10	12.00	39.30	41.50	14.70	18.00	9.20	34.40	47.50	6.90	22.20	30.30	57.40	4.80	12.30	10.40	23.00
BORGER	22.60	2.30	25.40	18.50	20.10		58.80	54.40	50.20	26.30	62.20	64.40	47.20	34.10	43.90	3.80	70.40	31.40	38.20	54.40	80.30	39.60	38.70	35.20	15.20
DALLAS	9.35	33.20	6.55	20.85	18.85	30.90		6.40	10.60	32.50	4.80	5.70	22.00	27.50	55.00	11.70	35.90	22.60	6.40	21.60	31.90	43.20	39.70	43.60	
DURANT	3.80	28.70	6.60	16.35	13.70	26.40	5.55	2.20		24.00	14.00	16.20	11.40	16.20	17.00	46.40	22.30	12.00	4.20	32.20	21.30	34.60	31.10	35.00	
ENID	8.80	16.10	11.60	4.70	6.30	13.80	17.10	14.80	12.60		36.00	38.10	20.90	7.80	20.90	22.50	44.20	5.20	12.00	28.20	54.10	16.60	12.50	9.00	11.10
FORT WORTH	11.15	35.00	8.35	22.65	20.65	32.70	2.50	1.50	7.35	18.30		9.10	25.40	28.20	30.90	58.40	15.20	39.30	26.00	9.80	25.00	35.30	46.60	43.10	47.00
GREENVILLE	12.30	36.15	9.50	23.80	21.80	33.85	2.95	6.30	8.50	20.05	4.75		27.60	30.40	33.10	60.60	6.10	41.50	28.20	12.00	16.00	37.50	48.80	45.30	49.20
HOLDENVILLE	2.20	26.00	5.00	13.05	7.70	24.80	11.55	8.20	6.00	11.00	13.35	14.50		13.20	5.60	43.40	33.70	21.30	9.00	15.60	43.60	9.90	26.60	24.80	32.00
OKLAHOMA CITY	4.70	20.20	7.50	7.85	9.45	17.90	13.00	10.70	8.50	4.10	14.80	15.95	6.90		18.70	30.30	36.40	11.20	4.20	20.40	46.30	22.60	18.50	15.00	18.90
OKMULGEE	5.10	23.10	7.90	10.15	4.80	23.10	14.45	11.10	8.90	11.00	16.25	17.40	2.90	9.80		43.40	39.20	15.80	14.50	21.10	49.10	4.40	21.00	19.30	32.00
PAMPA	20.60	4.30	23.40	16.50	18.10	2.00	28.90	26.60	24.40	11.80	30.70	31.85	22.80	15.90	22.80		66.60	27.60	34.40	50.60	76.50	39.00	34.90	31.40	11.40
PARIS	15.50	39.35	12.70	27.00	25.00	37.05	6.15	9.50	11.70	23.25	7.95	3.20	17.70	19.15	20.60	35.05		47.50	34.20	18.10	9.90	43.60	54.90	51.30	55.20
PONCA CITY	10.55	18.80	13.35	2.00	3.60	16.50	18.85	16.55	14.35	2.70	20.65	21.80	11.20	5.85	8.30	14.50	25.00		15.30	31.50	57.40	11.40	7.40	3.80	16.20
SHAWNEE	2.50	22.40	5.30	10.05	11.65	20.10	11.85	8.50	6.30	6.30	13.65	14.80	4.70	2.20	7.60	18.10	18.00	8.05		16.20	44.10	18.90	22.70	19.10	23.00
TEXARKANA	20.70	44.55	17.90	32.20	30.20	42.25	11.35	14.70	16.90	28.45	13.15	8.40	22.90	24.35	25.80	40.25	5.20	30.20	23.20	14.70		53.40	64.70	61.20	65.10
TULSA	7.40	20.80	10.20	7.85	2.50	20.80	16.75	13.40	11.20	8.70	18.55	19.70	5.20	11.85	2.30	20.50	22.90	6.00	9.90	13.40	28.10		16.70	15.00	27.60
WICHITA	14.40	22.65	17.20	2.10	6.45	20.35	22.70	20.40	18.20	6.55	24.50	25.65	13.95	9.70	11.05	18.35	28.85	3.85	11.90	20.40	34.05	8.75		4.00	23.50
WINFIELD	12.55	20.80	15.35		5.45	18.50	20.85	18.55	16.35	4.70	22.65	23.80	13.05	7.85	10.15	16.50	27.00	2.00	10.05	18.55	32.20	7.85	2.10		20.00
WOODWARD	14.60	10.30	17.40	10.50	12.10	8.00	22.90	20.60	18.40	5.80	24.70	25.85	16.80	9.90	16.80	6.00	29.05	8.50	12.10	20.60	34.25	14.50	12.35	10.50	

Service to and from Sherman-Denison, Texas temporarily suspended pending airport improvements. Fares do not include Federal and State taxes.  
**All fares and schedules herein are for information only and are subject to change without notice**

**ON MONDAY, TUESDAY, WEDNESDAY MOTHER AND CHILDREN (under 22) FLY FOR HALF-FARE WITH DAD AT FULL FARE.**



**\$\$\$SAVE BY THE 1/2 FARE FAMILY PLAN**

CITY	RESERVATIONS	TICKET OFFICE	MILES	PICK-UP TIME (a)	FARE
ADA, OKLA.	383	Chauncey Field	2	20	.50
AMARILLO, TEXAS	3-5830	Amarillo Air Terminal	10	45	1.15
ARDMORE, OKLA.	141	Gene Autry Air Base	17	30	1.00
ARKANSAS CITY, KANS.	No. 1	Strother Field	8 1/2	25	2.50
BARTLESVILLE, OKLA.	436	Burlingame Hotel	2	20	.75
BORGER, TEXAS	4700	Hutchinson County Airport	2	20	.50
DALLAS, TEXAS	Dixon-2409	Love Field	7	35	1.00
DURANT, OKLA.	2222	Eaker Field	5	20	1.00
ENID, OKLA.	478	Woodring Field	6	25	1.00
FORT WORTH, TEXAS	MA-8441	Hotel Texas	5	35	1.00
GREENVILLE, TEXAS	9049	Municipal Airport	7	40	1.00
HOLDENVILLE, OKLA.	160	Municipal Airport	1/2	15	.25
NORMAN, OKLA.	5016	Max Westheimer Field	2 1/2	15	.75
OKLA. CITY, OKLA.	ME 8-5582	Will Rogers Field	9	35	1.25
OKMULGEE, OKLA.	3268	Municipal Airport	4	15	1.00
PAMPA, TEXAS	3312	Municipal Airport	7	40	1.00
PARIS, TEXAS	3431	Cox Field	4 1/		