


effective October 28, 1962

LAKE CENTRAL

A I R L I N E S



effective October 28, 1962

LAKE CENTRAL AIRLINES

A I R L I N E S

LAKE CENTRAL AIRLINES

WEIR COOK AIRPORT, INDIANAPOLIS, INDIANA

GENERAL INFORMATION
RESERVATIONS-TICKET PURCHASE TIME LIMITS: All seats are reserved. Reservations are tentative until tickets are purchased. Tickets must be purchased at or before the time agreed upon when your reservation is confirmed, or all reservations will be cancelled. Please make Reservations well in advance through the nearest office listed inside folder, or through your Travel Agent. If your plans change, please cancel your reservations immediately.

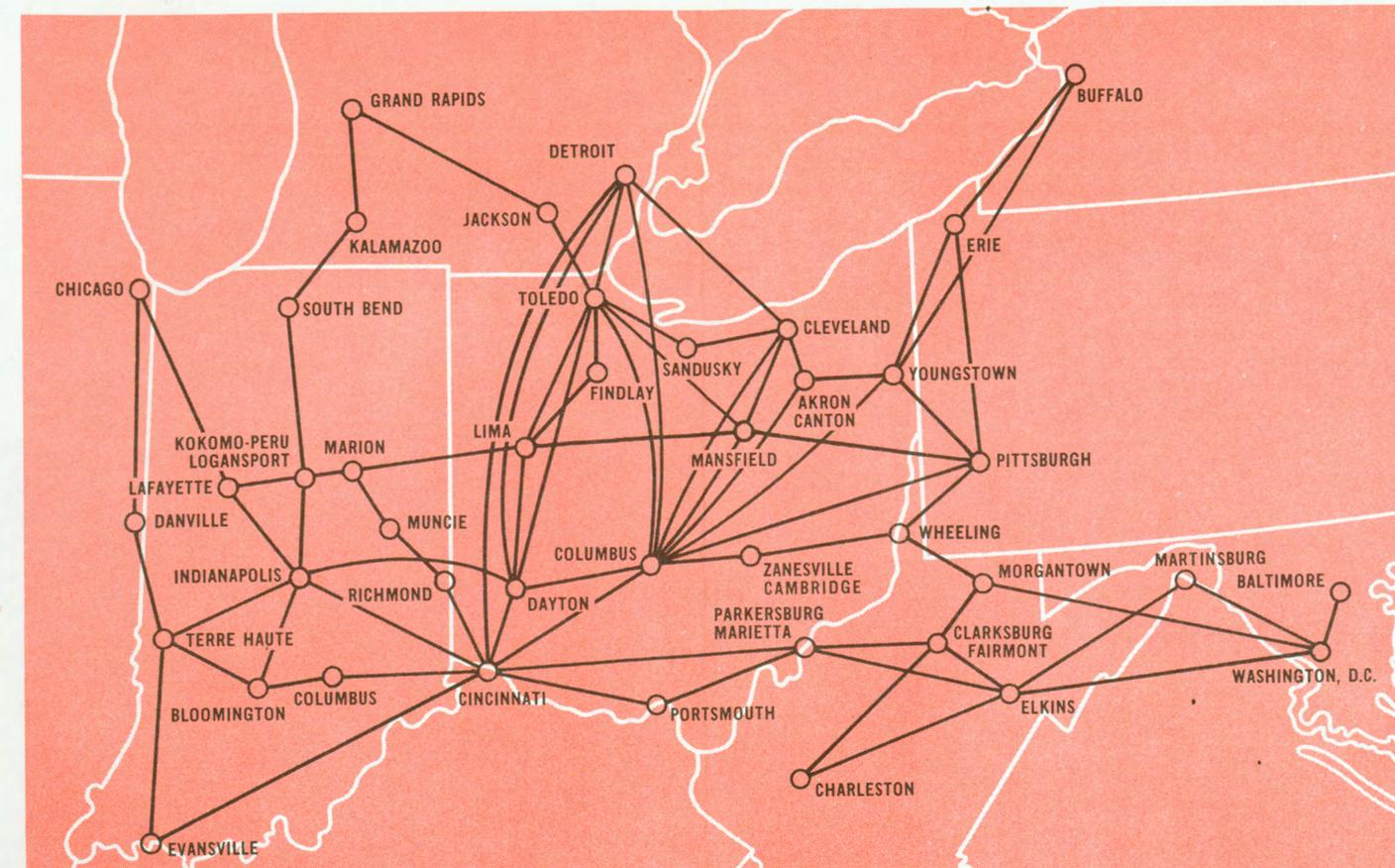

AIRPORT MINIMUM CHECK-IN TIME LIMITS

ALL of a local passenger's reservations will be cancelled, REGARDLESS OF TICKET STATUS, unless he checks-in for a reserved flight at least (5) minutes prior to flight departure time. CHECK IN EARLY. PLEASE HELP US TO KEEP YOUR FLIGHT ON SCHEDULE.

BAGGAGE: Forty (40) pounds of baggage is carried free. Baggage in excess of this amount, including parcels, briefcases, portable typewriters and cameras will be charged for at published excess rates. Unless extra value is declared and charges are paid before departure, the company's liability for baggage is limited to \$100.00 per passenger or the actual value of the baggage, whichever is less.

CHILDREN: One child, under 2 and not occupying a seat, will be carried free for each passenger over 12 who pays the full adult fare. No child under 5 may travel alone, but children between 5 and 12 may travel unaccompanied upon payment of the full adult fare. Children under 12 when accompanied by a passenger over 12, may travel at half fare.

SCHEDULES: Schedules shown are expected arrivals and departures, subject to change without notice. Schedules and connections are not guaranteed.



TICKET OFFICES

CITY	OFFICE	TELEPHONE	GROUND FARE	CITY	OFFICE	TELEPHONE	GROUND FARE
AKRON, Ohio	Akron-Canton Airport	253-8792	\$2.20	FINDLAY, Ohio	Ohio Oil Airport	422-7313	Taxi meter
BALTIMORE, Md.	Friendship Int'l.	685-3441	1.35	GRAND RAPIDS, Mich.	Kent County Airport	CHerry 1-4477	1.50
BLOOMINGTON, Ind.	Municipal Airport	VAlley 5-5451	Taxi Meter	INDIANAPOLIS, Ind.	Weir Cook Airport	WAlnut 5-7531	1.25
BUFFALO, N. Y.	Greater Buffalo Airport	NF 3-8282	1.50		Claypool Hotel	WAlnut 5-7531	1.25
CAMBRIDGE, Ohio	Zanesville Municipal Airport	432-6759		JACKSON, Mich.	Reynolds Airport	StAte 3-2791	1.00
CANTON, Ohio	Akron-Canton Airport	HY 9-5154	2.20	KALAMAZOO, Mich.	Municipal Airport	FlReside 9-2669	1.00
CHARLESTON, W. Va.	Kanawha County	Dickens 3-9418	1.10	KOKOMO, Ind.	Municipal Airport	GLadstone 7-5591	1.50
CHICAGO, Ill.	Midway (Ticketing only)	Financial 6-9020		LAFAYETTE, Ind.	Purdue Univ. Airport	Rlverside 3-1841	1.00
	O'Hare Int'l.	Financial 6-9020	2.25	LIMA, Ohio	Allen County Airport	CApital 5-0075	2.00
	39 S. Wabash (TWA)	Financial 6-9020		LOGANSPORT, Ind.	Kokomo Municipal Airport	See Kokomo, Ind.	Taxi meter
	Conrad Hilton Hotel (TWA)	Financial 6-9020		MANSFIELD, Ohio	Municipal Airport	LAfayette 4-7411	1.25
	120 S. LaSalle St. Bldg. (TWA)	Financial 6-9020		MARIETTA, Ohio	Wood County Airport	DRake 5-7731	1.50
	360 N. Michigan Blvd. (TWA)	Financial 6-9020		MARTINSBURG, W. Va.	Municipal Airport	ORleans 4-6585	Taxi meter
CINCINNATI, Ohio	Greater Cincinnati Airport	DUbar 1-3900	1.50	MARTINSBURG, W. Va.	Martinsburg Airport	267-2901	1.75
CLARKSBURG, W. Va.	106 Dixie Terminal Bldg.	DUbar 1-3900	1.50	MORGANTOWN, W. Va.	Municipal	LInden 2-3301	85
CLEVELAND, Ohio	Benedum	VIctor 2-3531	1.10	MUNCIE, Ind.	Johnson Field	ATias 8-3629	Taxi meter
COLUMBUS, Ind.	Municipal Airport	CLearwater 2-5050	1.35	PARKERSBURG, W. Va.	Wood County Airport	HUdson 5-5541	1.50
COLUMBUS, Ohio	Bakalar Air Force Base	372-8287	1.50	PERU, Ind.	Kokomo Municipal Airport	See Kokomo, Ind.	Taxi meter
DANVILLE, Ill.	Port Columbus Airport	228-4564	1.50	PITTSBURGH, Pa.	Greater Pittsburgh Airport	SPaulding 1-4938	1.50
DAYTON, Ohio	Vermilion County Airport	Hickory 6-4727	1.50	PORTSMOUTH, Ohio	Scioto County Airport	EL 4-2511	Taxi meter
DETROIT, Mich.	Municipal Airport	222-8684	1.40	PORTSMOUTH, Ohio	Scioto County Airport	MInford, O. SPruce 9-3011	Taxi meter
	Willow Run Airport	965-0850	1.85	RICHMOND, Ind.	Municipal Airport	4-1121	Taxi meter
	1-132 General Motors Bldg.	965-0850		SOUTH BEND, Ind.	St. Joseph County Airport	CEntral 3-5181	1.00
ELKINS, W. Va.	Municipal	636-3220	.90	TERRE HAUTE, Ind.	Hulman Field	LIncoln 6159	1.50
ERIE, Pa.	Port Erie Airport	TEmpLe 8-2034	1.25	TOLEDO, Ohio	Toledo Express Airport	243-8211	1.75
EVANSVILLE, Ind.	Dress Memorial	HArrison 3-7746	1.25	WARREN, Ohio	Youngstown Airport	856-5921	1.50
FAIRMONT, W. Va.	Benedum	366-4760	2.88	WASHINGTON, D.C.	National	SErling 3-3020	1.35
				WHEELING, W. Va.	Wheeling-Ohio Co.	CRestview 7-1717	1.75
				YOUNGSTOWN, Ohio	Municipal Airport	545-2511	1.50
				ZANESVILLE, Ohio	Municipal Airport	GLadstone 2-7561	1.50

Ground fare based on airport limousine only and includes Federal Tax. Taxi fares slightly higher. All fares shown are to downtown area or specific hotels.

Chicago Helicopter Airways scheduled service between Loop, Winnetka, Gary and O'Hare and Midway Airports.

CALL TOLL-FREE NUMBERS IN THESE CITIES FOR RESERVATIONS ON LAKE CENTRAL FLIGHTS FROM NEARBY AIRPORTS

CITY	TELEPHONE	AIRPORT AT	CITY	TELEPHONE	AIRPORT AT
BENTON HARBOR, Mich.	ENterprise 7667	South Bend, Ind.	NILES, Michigan	ENterprise 7667	South Bend, Ind.
CHAMPAIGN, Ill.	ENterprise 3387	Danville, Ill.	ST. JOSEPH, Mich.	ENterprise 7667	South Bend, Ind.
ELKHART, Ind.	ENterprise 7667	South Bend, Ind.	SHARON, Pa.	ZENith 0174	Youngstown, Ohio
NEW CASTLE, Pa.	ZENith 0174	Youngstown, Ohio	SPRINGFIELD, Ohio	325-7741	Dayton, Ohio

LAKE CENTRAL AIRLINES



COMPLETE WESTBOUND SYSTEM SCHEDULE

Read Down	EQUIPMENT FLIGHT NUMBER EXCEPTIONS TO DAILY FREQUENCY TIMES SHOWN ARE LOCAL TIMES EFFECTIVE OCTOBER 28, 1962	City Code																
		514 Ex Su AM	302 AM	110 AM	620 Ex Su AM	52 Ex Su AM	30 Ex Su AM	714 Note AM	926 Ex Sa AM	350 Ex Sa PM	422 Ex Su AM	618 Ex Sa Su AM	512 Ex Sa Su AM	661 Note AM	522 Ex Sa Note PM	54 Ex Su AM	474 AM	716 PM
BALTIMORE, MD. (Friendship)	EST Lv										8 00						11 20	BAL
WASHINGTON, DC. (National)	Lv										8 25						11 45	DCA
WASHINGTON, DC. (National)	Lv										8 55						12 00	DCA
BUFFALO, N. Y.	Lv					7 00												BUF
ERIE, PA.	Ar					7 36												ERI
ERIE, PA.	Lv					7 45											12 30	ERI
YOUNGSTOWN, OHIO	Ar					8 11											1 03	YNG
YOUNGSTOWN, OHIO	Lv					8 20											1 07	YNG
PITTSBURGH, PA.	Ar					8 20											1 37	PIT
PITTSBURGH, PA.	Lv					8 20											1 37	PIT
Wheeling, W. Va.	Lv					8 05											2 12	HLG
Wheeling, W. Va.	Ar					8 27											2 12	HLG
Martinsburg, W. Va.	Lv					8 31											2 16	HLG
Martinsburg, W. Va.	Ar					8 31											2 16	HLG
Morgantown, W. Va.	Lv					8 59											2 44	MRB
Morgantown, W. Va.	Ar					8 59											2 44	MRB
Wheeling, W. Va.	Lv					9 03											2 48	MGW
Wheeling, W. Va.	Ar					9 03											2 48	MGW
Elkins, W. Va.	Lv					9 24											3 09	EKN
Clarksburg/Fairmont, W. Va.	Lv					9 32											3 09	EKN
Clarksburg/Fairmont, W. Va.	Ar					9 32											3 09	EKN
Elkins, W. Va.	Lv					9 58											3 20	EKN
Elkins, W. Va.	Ar					9 58											3 20	EKN
CHARLESTON, W. Va.	Lv					10 46											4 05	CRW
CHARLESTON, W. Va.	Ar					10 46											4 05	CRW
YOUNGSTOWN, OHIO	Ar					8 11											11 15	YNG
YOUNGSTOWN, OHIO	Lv					8 20											11 15	YNG
Akron/Canton, Ohio	Lv					8 42											11 15	YNG
Akron/Canton, Ohio	Ar					8 42											11 15	YNG
Sandusky, Ohio	Lv					8 50											11 15	YNG
Sandusky, Ohio	Ar					8 50											11 15	YNG
Zanesville/Cambridge, O.	Lv					8 47											11 15	YNG
Zanesville/Cambridge, O.	Ar					8 47											11 15	YNG
Parkersburg/Marietta	Lv					9 07											11 15	YNG
Parkersburg/Marietta	Ar					9 07											11 15	YNG
Portsmouth, Ohio	Lv					10 58											11 47	PMH
Portsmouth, Ohio	Ar					10 58											11 47	PMH
DETROIT, MICH. (Willow Run)	Lv					7 00											9 30	YIP
DETROIT, MICH. (Willow Run)	Ar					7 00											9 30	YIP
CLEVELAND, OHIO	Lv					7 20											9 35	CLE
CLEVELAND, OHIO	Ar					7 20											9 35	CLE
AKRON/CANTON, OHIO	Lv					7 15											10 08	YIP
AKRON/CANTON, OHIO	Ar					7 15											10 08	YIP
AKRON/CANTON, OHIO	Lv					7 54											10 38	CAK
AKRON/CANTON, OHIO	Ar					7 54											10 38	CAK
COLUMBUS, OHIO	Lv					7 28											10 54	CMH
COLUMBUS, OHIO	Ar					7 28											10 54	CMH
Mansfield, Ohio	Lv					7 32											11 05	MFD
Mansfield, Ohio	Ar					7 32											11 05	MFD
Toledo, Ohio	Lv					7 45											12 10	TOL
Toledo, Ohio	Ar					7 45											12 10	TOL
Mansfield, Ohio	Lv					7 55											12 18	MFD
Mansfield, Ohio	Ar					7 55											12 18	MFD
Findlay, Ohio	Lv					9 26											1 02	FDY
Findlay, Ohio	Ar					9 26											1 02	FDY
COLUMBUS, OHIO	Lv					8 03											1 10	LIA
COLUMBUS, OHIO	Ar					8 03											1 10	LIA
Lima, Ohio	Lv					8 07											1 10	LIA
Lima, Ohio	Ar					8 07											1 10	LIA
DAYTON, OHIO	Lv					8 39											1 25	DAY
DAYTON, OHIO	Ar					8 39											1 25	DAY
DAYTON, OHIO	Lv					8 47											1 25	DAY
DAYTON, OHIO	Ar					8 47											1 25	DAY
CINCINNATI, OHIO	Lv					9 15											1 35	CVG
CINCINNATI, OHIO	Ar					9 15											1 35	CVG
CINCINNATI, OHIO	Lv					6 10											1 54	RID
CINCINNATI, OHIO	Ar					6 10											1 54	RID
INDIANAPOLIS, INDIANA	Lv					7 10											2 10	IND
INDIANAPOLIS, INDIANA	Ar					7 10											2 10	IND
Bloomington, Indiana	Lv					7 35											2 10	IND
Bloomington, Indiana	Ar					7 35											2 10	IND
Muncie, Indiana	Lv					7 39											2 10	IND
Muncie, Indiana	Ar					7 39											2 10	IND
Muncie, Indiana	Lv					8 51											3 11	MIE
Muncie, Indiana	Ar					8 51											3 11	MIE
Marion, Indiana	Lv					9 05											3 15	MZZ
Marion, Indiana	Ar					9 05											3 15	MZZ
Kokomo/Logansport	Lv					9 41											3 46	OKK
Kokomo/Logansport	Ar					9 41											3 46	OKK
Peru, Indiana	Lv					9 09											4 11	SBN
Peru, Indiana	Ar					9 09											4 11	SBN
South Bend, Indiana	Lv					10 24											4 11	SBN
South Bend, Indiana	Ar					10 24											4 11	SBN
Kalamazoo, Michigan	Lv					10 28											4 11	AZO
Kalamazoo, Michigan	Ar					10 28											4 11	AZO
Jackson, Michigan	Lv					10 59											4 11	JXN
Jackson, Michigan	Ar					10 59											4 11	JXN
GRAND RAPIDS, MICH.	Lv					11 24											4 11	GRR
GRAND RAPIDS, MICH.	Ar					11 24											4 11	GRR
Terre Haute, Indiana	Lv					7 03											11 53	HUF
Terre Haute, Indiana	Ar					7 03											11 53	HUF
EVANSVILLE, INDIANA	Lv					7 08											12 41	EVV
EVANSVILLE, INDIANA	Ar					7 08											12 41	EVV
EVANSVILLE, INDIANA	Lv					7 36											9 50	HUF
EVANSVILLE, INDIANA	Ar					7 36											9 50	HUF
Terre Haute, Indiana	Lv					7 40											10 37	HUF
Terre Haute, Indiana	Ar					7 40											10 37	HUF
Danville, Illinois	Lv					9 35											10 42	DNV
Danville, Illinois	Ar					9 35											10 42	DNV
Danville, Illinois	Lv					9 45											11 10	DNV
Danville, Illinois	Ar					9 45											11 10	DNV
Lafayette, Indiana	Lv					7 44											11 15	LAF
Lafayette, Indiana	Ar					7 44											11 15	LAF
Lafayette, Indiana	Lv					7 50											12 15	LAF
Lafayette, Indiana	Ar					7 50											12 15	LAF
CHICAGO, ILL. (O'Hare)	Lv					7 50											12 15	ORD
CHICAGO, ILL. (O'Hare)	Ar					7 50											12 15	ORD

All times shown are local times. ○—24-26 passenger Douglas DC-3 equipment. ◐—44 passenger radar Convair 340 equipment. AM—Light Face. PM—Dark Face. Where departure only is shown arrival time of DC-3 equipment is approximately four minutes earlier—eight minutes for Convairs. Lake Central approved on-line minimum connecting time is 5 minutes. N—Daylight operation only.

For Explanation of abbreviations and reference marks used, but unexplained, see Page 1.

ISSUED: OCTOBER 8, 1962

EFFECTIVE: OCTOBER 28, 1962

LAKE CENTRAL AIRLINES

COMPLETE EASTBOUND SYSTEM SCHEDULE

Read Down	EQUIPMENT FLIGHT NUMBER EXCEPTIONS TO DAILY FREQUENCY TIMES SHOWN ARE LOCAL TIMES EFFECTIVE OCTOBER 28, 1962	663		541		517		51		703		36		535		537		533		503		561		521		705		115		291		457		593		53		City Code
		Ex	Sa	AM	AM	Ex	Sa	AM	AM	Ex	Sa	AM	AM	Ex	Sa	AM	AM	Ex	Sa	AM	AM	Ex	Sa	AM	AM	Ex	Sa	AM	AM	Ex	Sa	AM	AM	Ex	Sa	PM	PM	
CHICAGO, ILL. (O'Hare)	CST Lv																																			ORD		
Lafayette, Indiana	CDT Ar																																			LAF		
Lafayette, Indiana	CDT Lv																																			LAF		
Danville, Illinois	CST Lv																																			DNV		
Danville, Illinois	CST Ar																																			DNV		
Terre Haute, Indiana	Ar																																			HUF		
Terre Haute, Indiana	Lv																																			HUF		
Terre Haute, Indiana	Lv																																			HUF		
EVANSVILLE, INDIANA	Ar																																			EVV		
EVANSVILLE, INDIANA	Lv																																			EVV		
Terre Haute, Indiana	Ar																																			HUF		
Terre Haute, Indiana	Lv																																			HUF		
GRAND RAPIDS, MICH.	EST Lv																																			GRR		
Jackson, Michigan	Lv																																			JXN		
Kalamazoo, Michigan	Lv																																			AZO		
South Bend, Indiana	Ar																																			SBN		
South Bend, Indiana	Lv																																			SBN		
Kokomo, Logansport	CDT Ar																																			OKK		
Kokomo, Logansport	CDT Lv																																			OKK		
Peru, Indiana	CDT Lv																																			OKK		
Marion, Indiana	EST Lv																																			MZZ		
Muncie, Indiana	Ar																																			MIE		
Muncie, Indiana	Ar																																			MIE		
Bloomington, Indiana	CDT Ar																																			BMG		
Bloomington, Indiana	CDT Lv																																			BMG		
INDIANAPOLIS, INDIANA	EST Ar																																			IND		
INDIANAPOLIS, INDIANA	Lv																																			IND		
Columbus, Indiana	CDT Lv																																			CBW		
Richmond, Indiana	EST Lv																																			RID		
CINCINNATI, OHIO	Ar																																			CVG		
CINCINNATI, OHIO	Ar																																			DAY		
DAYTON, OHIO	Ar																																			DAY		
DAYTON, OHIO	Lv																																			LIA		
Lima, Ohio	Ar																																			LIA		
Lima, Ohio	Lv																																			LIA		
COLUMBUS, OHIO	Ar																																			CMH		
COLUMBUS, OHIO	Lv																																			FDY		
Findlay, Ohio	Ar																																			MFD		
Mansfield, Ohio	Ar																																			TOL		
Toledo, Ohio	Ar																																			MFD		
Toledo, Ohio	Lv																																			TOL		
Mansfield, Ohio	Ar																																			MFD		
Mansfield, Ohio	Lv																																			CMH		
COLUMBUS, OHIO	Ar																																			CAK		
Akron/Canton, Ohio	Ar																																			CAK		
Akron/Canton, Ohio	Lv																																			CAK		
DETROIT, MICH. (Willow Run)	Ar																																			YIP		
DETROIT, MICH. (Willow Run)	Lv																																			YIP		
CLEVELAND, OHIO	Ar																																			CLE		
DETROIT, MICH. (Willow Run)	Ar																																			YIP		
Portsmouth, Ohio	Lv																																			PMH		
Parkersburg/Marietta	Ar																																			PKB		
Parkersburg/Marietta	Lv																																			PKB		
Zanesville/Cambridge, Ohio	Ar																																			ZVZ		
Zanesville/Cambridge, Ohio	Lv																																			ZVZ		
Sandusky, Ohio	Ar																																			SKY		
Sandusky, Ohio	Lv																																			SKY		
Akron/Canton, Ohio	Ar																																			CAK		
Akron/Canton, Ohio	Lv																																			CAK		
YOUNGSTOWN, OHIO	Ar																																			CAK		
YOUNGSTOWN, OHIO	Lv																																			YNG		
YOUNGSTOWN, OHIO	Ar																																			CRW		
CHARLESTON, W. VA.	Lv																																			CRW		
Elkins, W. Va.	Ar																																			EKN		
Elkins, W. Va.	Lv																																			EKN		
Clarksburg/Fairmont, W. Va.	Ar																																			CKB		
Clarksburg/Fairmont, W. Va.	Lv																																			CKB		
Elkins, W. Va.	Ar																																			EKN		
Elkins, W. Va.	Lv																																			EKN		
Wheeling, W. Va.	Ar																																					

CONDENSED SCHEDULES

CINCINNATI-INDIANAPOLIS-SOUTH BEND-GRAND RAPIDS

Flight Number	620	522	534	36	Flight Number	35	353	457	265
Exceptions	* Ex Sa Su	Ex Sa Note 1		* Ex Sa	Exceptions	Ex Su	Ex Su	Ex Sa Su	Ex Sa
CINCINNATI	EST Lv	*	1 00	6 00	GRAND RAPIDS	EST Lv	6 20	1 00	5 25
INDIANAPOLIS	EST Ar	8 54	1 48	6 48	KALAMAZOO	EST Lv	6 51	1 31	5 56
INDIANAPOLIS	EST Lv	9 10	2 10		SOUTH BEND	EST Lv	7 25	1 59	6 30
KOKOMO/	CDT Ar	9 41			KOKOMO/	CDT Ar		2 37	
LOGANSPOUT/PERU	CDT Lv	9 45			LOGANSPOUT/PERU	CDT Lv		2 41	
SOUTH BEND	EST Ar	10 24	3 11		INDIANAPOLIS	EST Ar		3 11	7 29
KALAMAZOO	EST Ar	10 55	3 42		INDIANAPOLIS	EST Lv		11 55	7 55
GRAND RAPIDS	EST Ar	11 24	4 11		CINCINNATI	EST Ar		12 41	8 41

* From Columbus, O. & Dayton Note 1: Originates Indianapolis Sunday

CHARLESTON/CINCINNATI/COLUMBUS TO WASHINGTON/BALTIMORE

Flight Number	541	661	475	557	Flight Number	422	474	467	418
Exceptions	Ex Su			Ex Sa	Exceptions	Ex Su	Ex Su	Ex Su	Ex Sa
Additional Stops	1	2	1	1	Additional Stops	2	1	2	1
CHARLESTON, W. VA.	EST Lv		3 50		BALTIMORE	EST Lv	8 00	11 20	1 00
CINCINNATI	EST Lv	7 40		4 10	WASHINGTON, D.C.	EST Lv	8 55	12 00	1 45
PARKERSBURG/MARIETTA	EST Lv	9 15		5 50	WHEELING	EST Lv			3 49
CLARKSBURG/FAIRMONT, W. VA.	EST Lv	10 00		6 30	COLUMBUS, O.	EST Ar			4 54
MARTINSBURG	EST Lv	10 56		6 12	MARTINSBURG	EST Ar		12 37	6 33
COLUMBUS, O.	EST Lv		11 05		CLARKSBURG/FAIRMONT, W. VA.	EST Ar	10 15	1 59	7 36
WHEELING	EST Lv		12 20		PARKERSBURG/MARIETTA	EST Ar	10 58		8 18
WASHINGTON, D.C.	EST Ar	11 29	2 04	6 45	CINCINNATI	EST Ar	12 35		9 55
BALTIMORE	EST Ar	12 01	2 41	7 26	CHARLESTON, W. VA.	EST Ar		2 50	

Note: Flights arrive Washington & Cincinnati 10-20 minutes earlier than indicated departure times.

CINCINNATI/INDIANAPOLIS/DAYTON/COLUMBUS TO DETROIT

Flight Number	617	51	521	53	525	55	57	Flight Number	52	618	54	518	56	526	58
Exceptions	Ex Sa Su	Ex Sa		Ex Sa	Ex Sa	Ex Sa	Ex Sa	Exceptions	Ex Sa Su	Ex Sa Su	Ex Su	Ex Sa	Ex Sa	Ex Sa	Ex Sa
									DC-3	Convair					
CINCINNATI	EST Lv	7 05	9 50		4 05	4 55	7 50	DETROIT	EST Lv	7 20	9 30	11 45	2 10	5 05	7 15
INDIANAPOLIS	EST Lv			2 20				TOLEDO	EST Lv	7 55	10 02	12 18	2 47		7 48
DAYTON	EST Lv	7 43	10 35		3 13	5 32	8 30	FINDLAY	EST Lv			3 14			
COLUMBUS, O.	EST Lv	7 20			5 05			LIMA	EST Lv			3 40			
LIMA	EST Lv		11 09					COLUMBUS, O.	EST Ar		10 54				
FINDLAY	EST Lv		11 33					DAYTON	EST Ar	8 39		1 02	4 11	6 01	8 07
TOLEDO	EST Lv	8 24	8 35	11 59	4 06		9 25	INDIANAPOLIS	EST Ar			1 54			
DETROIT	EST Ar	8 50	9 00	12 25	4 30	6 14	9 49	CINCINNATI	EST Ar	9 15		4 50	6 38	9 11	9 13

INDIANAPOLIS-DAYTON-COLUMBUS-AKRON-YOUNGSTOWN-BUFFALO

Flight Number	35	535	53	37	467	569	Flight Number	620	30	54	699	36	836
Exceptions	Ex Sa	Ex Sa Only	Ex Sa	Ex Sa	Ex Sa	Ex Sa	Exceptions	Ex Sa	Ex Su	Ex Su	Ex Sa	Ex Sa	Ex Sa Only
								DC-3	Convair				
INDIANAPOLIS	EST Lv	8 30	8 30	2 20	4 00	8 00	BUFFALO	EST Lv		7 00		3 25	3 25
DAYTON	EST Lv	9 20	9 25	3 03	4 55	8 55	ERIE	EST Lv		7 45	from	4 10	4 14
COLUMBUS	EST Lv	10 00	10 10		5 40	9 30	YOUNGSTOWN	EST Lv		8 20	Detroit	4 45	4 51
AKRON	EST Lv	10 45	11 00	to	6 30	6 05	AKRON	EST Lv		8 50	Toledo	3 00	5 15
YOUNGSTOWN	EST Lv	11 15	11 30	Toledo	7 00		COLUMBUS	EST Ar	7 15L	9 26	3 44	5 51	6 04
ERIE	EST Ar	11 40	11 59	Detroit	7 25		DAYTON	EST Ar	7 54	10 10	1 10L	6 35	6 59
BUFFALO	EST Ar	12 25	12 45		8 10		INDIANAPOLIS	EST Ar	8 54	11 04	1 54	7 29	7 59

L-Departure

COLUMBUS-DETROIT

COLUMBUS-CLEVELAND

COLUMBUS-AKRON/CANTON

Flight Number	617	663	35	535	677	525	467	37	Flight Number	30	661	618	699	36	836	526	768	
Exceptions	Ex Sa Su	Ex Sa Su	Ex Sa	Sa Only	Ex Sa	Ex Sa	Ex Sa		Exceptions	Ex Su	Ex Sa Su	Ex Sa Su	Ex Sa	Ex Sa	Sa Only	Ex Sa	Ex Sa	
COLUMBUS, O.	EST Lv	7 20	7 25	10 00	10 10	4 15	5 05	5 15	5 40	DETROIT	EST Lv		9 30			7 00		
MANSFIELD	EST Lv		8 01			4 51				TOLEDO	EST Lv		10 02					
AKRON/CANTON	EST Ar		8 30	10 38	10 56					CLEVELAND	EST Lv		2 30				7 40	
CLEVELAND	EST Ar		8 30			5 20				AKRON/CANTON	EST Lv	8 50		3 00	5 15	5 20		
TOLEDO	EST Lv	8 24								MANSFIELD	EST Lv		10 08				8 13	
DETROIT	EST Ar	8 50					6 14			COLUMBUS, O.	EST Ar	9 26	10 38	10 54	3 44	5 51	6 04	8 07

ONE WAY PASSENGER FARES

AND	Akron	Baltimore	Bloomington, Ind.	Buffalo	Charleston, W. Va.	Chicago	Cincinnati	Clarksville	Cleveland	Columbus, Ind.	Columbus, Ohio	Danville, Ill.	Dayton	Detroit	Elkins	Erie	Evansville	Findlay	Grand Rapids	Indianapolis
BALTIMORE, Md.	24.55	24.90	40.90	38.70	30.45	21.50	20.20	19.40	23.55	23.15	23.15	18.30	16.05	28.95	21.05	21.05	25.55	25.55	15.00	22.10
BLOOMINGTON, Ind.	24.90	40.90	38.70	30.45	21.50	20.20	19.40	23.55	23.15	23.15	18.30	16.05	28.95	21.05	21.05	25.55	25.55	15.00	22.10	22.10
BUFFALO, N. Y.	17.15	27.20	38.70	30.45	21.50	20.20	19.40	23.55	23.15	23.15	18.30	16.05	28.95	21.05	21.05	25.55	25.55	15.00	22.10	22.10
CHARLESTON, W. Va.	21.90	23.50	33.80	30.45	21.50	20.20	19.40	23.55	23.15	23.15	18.30	16.05	28.95	21.05	21.05	25.55	25.55	15.00	22.10	22.10
CHICAGO, Illinois	32.85	43.70	17.35	45.30	44.10	21.50	20.20	19.40	23.55	23.15	23.15	18.30	16.05	28.95	21.05	21.05	25.55	25.55	15.00	22.10
CINCINNATI, Ohio	18.60	34.00	10.65	31.70	26.75	21.50	20.20	19.40	23.55	23.15	23.15	18.30	16.05	28.95	21.05	21.05	25.55	25.55	15.00	22.10
CLARKSBURG, W. Va.	18.40	17.15	27.10	25.10	10.15	38.15	18.60	19.40	23.55	23.15	23.15	18.30	16.05	28.95	21.05	21.05	25.55	25.55	15.00	22.10
CLEVELAND, Ohio	6.00	25.00	26.20	16.35	22.95	30.35	18.60	19.40	23.55	23.15	23.15	18.30	16.05	28.95	21.05	21.05	25.55	25.55	15.00	22.10
COLUMBUS, Ind.	22.50	38.30	6.00	36.05	31.40	19.90	8.00	24.80	23.55	23.15	23.15	18.30	16.05	28.95	21.05	21.05	25.55	25.55	15.00	22.10
COLUMBUS, Ohio	10.25	27.35	18.40	24.00	22.40	24.60	11.90	11.90	23.55	23.15	23.15	18.30	16.05	28.95	21.05	21.05	25.55	25.55	15.00	22.10
DANVILLE, Ill.	29.95	47.50	9.85	41.95	40.55	10.85	17.05	33.90	23.55	23.15	23.15	18.30	16.05	28.95	21.05	21.05	25.55	25.55	15.00	22.10
DAYTON, Ohio	14.80	30.90	13.85	27.85	25.55	19.75	7.10	22.00	23.55	23.15	23.15	18.30	16.05	28.95	21.05	21.05	25.55	25.55	15.00	22.10
DETROIT, Mich.	12.60	32.10	24.40	25.30	30.05	27.85	19.75	26.25	23.55	23.15	23.15	18.30	16.05	28.95	21.05	21.05	25.55	25.55	15.00	22.10
ELKINS, W. Va.	20.85	15.65	29.40	27.55	10.15	40.05	22.25	5.70	21.80	23.55	23.15	18.30	16.05	28.95	21.05	21.05	25.55	25.55	15.00	22.10
ERIE, Pa.	10.75	25.10	32.30	9.70	22.95	38.80	25.30	18.75	11.70	23.55	23.15	18.30	16.05	28.95	21.05	21.05	25.55	25.55	15.00	22.10
EVANSVILLE, Ind.	29.40	46.60	12.90	43.00	38.30	21.80	14.90	31.70	31.40	23.55	23.15	18.30	16.05	28.95	21.05	21.05	25.55	25.55	15.00	22.10
FINDLAY, Ohio	15.65	38.90	19.30	27.85	31.30	22.70	13.95	27.85	12.90	23.55	23.15	18.30	16.05	28.95	21.05	21.05	25.55	25.55	15.00	22.10
GRAND RAPIDS, Mich.	22.10	44.25	22.50	30.50	37.70	26.00	24.80	34.45	19.40	23.55	23.15	18.30	16.05	28.95	21.05	21.05	25.55	25.55	15.00	22.10
INDIANAPOLIS, Ind.	21.00	39.75	6.35	34.05	33.05	14.25	10.55	26.75	21.00	23.55	23.15	18.30	16.05	28.95	21.05	21.05	25.55	25.55	15.00	22.10
JACKSON, Mich.	16.95	40.25	25.90	28.15	32.85	28.50	19.60	29.40	14.25	24.40	23.55	23.15	18.30	16.05	28.95	21.05	21.05	25.55	25.55	15.00
KALAMAZOO, Mich.	25.20	48.80	19.50	36.20	41.10	22.85	21.90	37.60	22.50	22.00	23.55	23.15	18.30	16.05	28.95	21.05	21.05	25.55	25.55	15.00
KOKOMO, Ind.	22.60	43.00	10.05	35.25	35.75	13.55	12.60	29.40	19.80	12.80	19.20	14.70	14.35	17.55	31.40	28.50	17.75	12.50	15.55	7.10
LAFAYETTE, Ind.	25.75	43.70	10.40	38.40	37.10	10.40	14.05	30.90	23.05											