


effective April 28, 1963

LAKE CENTRAL

A I R L I N E S



effective April 28, 1963

LAKE CENTRAL AIRLINES

A I R L I N E S

LAKE CENTRAL AIRLINES

GENERAL INFORMATION

RESERVATIONS-TICKET PURCHASE TIME LIMITS: All seats are reserved. Reservations are tentative until tickets are purchased. Tickets must be purchased at or before the time agreed upon when your reservation is confirmed, or all reservations will be cancelled. Please make Reservations well in advance through the nearest office listed inside folder, or through your Travel Agent. If your plans change, please cancel your reservations immediately.

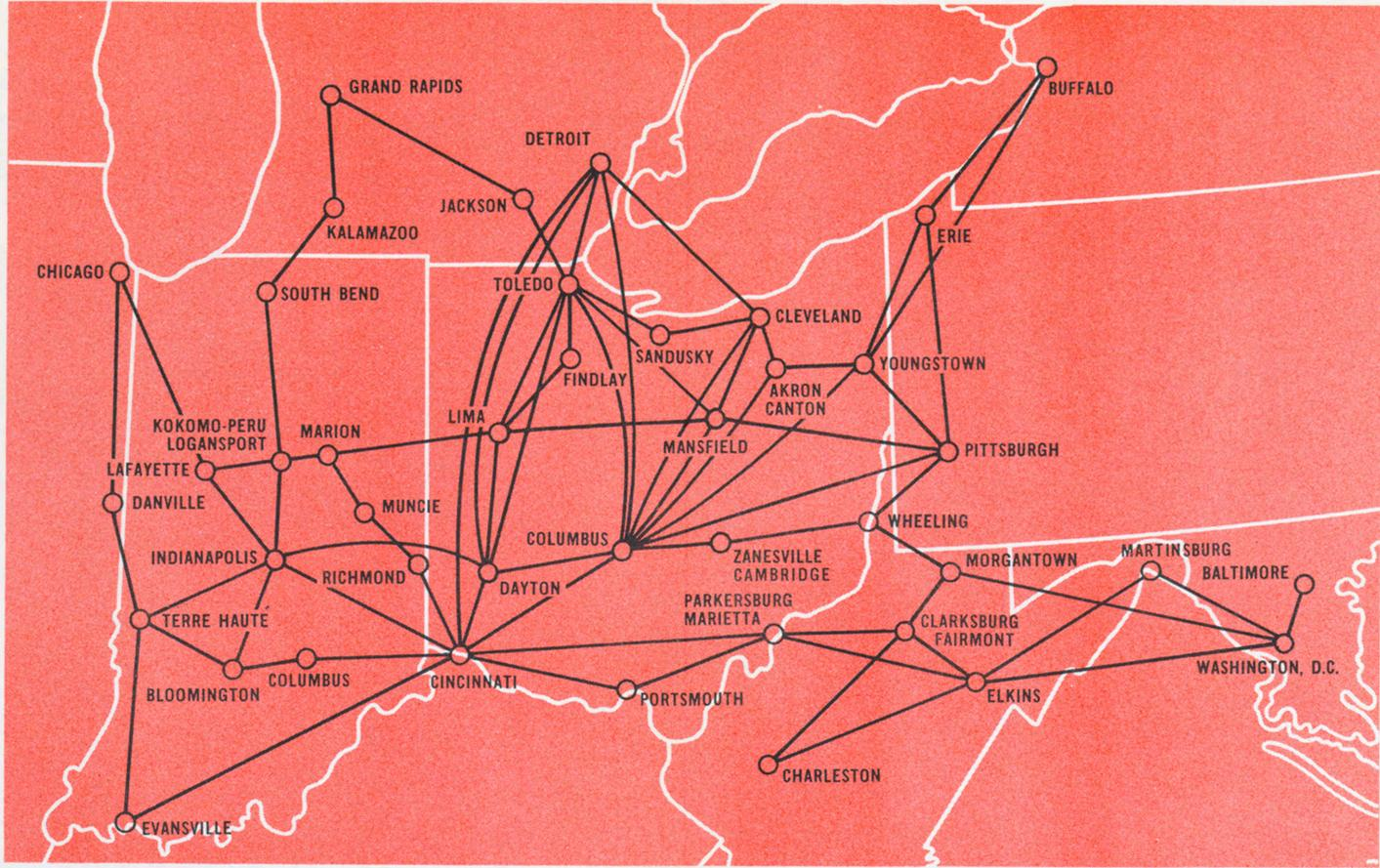

AIRPORT MINIMUM CHECK-IN TIME LIMITS

ALL of a local passenger's reservations will be cancelled. REGARDLESS OF TICKET STATUS, unless he checks-in for a reserved flight at least (5) minutes prior to flight departure time. CHECK IN EARLY. PLEASE HELP US TO KEEP YOUR FLIGHT ON SCHEDULE.

BAGGAGE: Forty (40) pounds of baggage is carried free. Baggage in excess of this amount, including parcels, briefcases, portable typewriters and cameras will be charged for at published excess rates. Unless extra value is declared and charges are paid before departure, the company's liability for baggage is limited to \$100.00 per passenger or the actual value of the baggage, whichever is less.

CHILDREN: One child, under 2 and not occupying a seat, will be carried free for each passenger over 12 who pays the full adult fare. No child under 5 may travel alone, but children between 5 and 12 may travel unaccompanied upon payment of the full adult fare. Children under 12 when accompanied by a passenger over 12, may travel at half fare.

SCHEDULES: Schedules shown are expected arrivals and departures, subject to change without notice. Schedules and connections are not guaranteed.



TICKET OFFICES

CITY	OFFICE	TELEPHONE	GROUND FARE	CITY	OFFICE	TELEPHONE	GROUND FARE
AKRON, Ohio	Akron-Canton Airport	253-8792	\$2.20	FINDLAY, Ohio	Ohio Oil Airport	422-7313	Taxi meter
BALTIMORE, Md.	Friendship Int'l.	685-3441	1.35	GRAND RAPIDS, Mich.	Kent County Airport	CHerry 1-4477	1.50
BLOOMINGTON, Ind.	Municipal Airport	VAlley 5-5451	Taxi Meter	INDIANAPOLIS, Ind.	Weir Cook Airport	WAlnut 5-7531	1.25
BUFFALO, N. Y.	Greater Buffalo Airport	NF 3-8282	1.50		Claypool Hotel	WAlnut 5-7531	1.25
CAMBRIDGE, Ohio	Zanesville Municipal Airport	432-6759	7.50*	JACKSON, Mich.	Reynolds Airport	STate 3-2791	1.00
CANTON, Ohio	Akron-Canton Airport	HY 9-5154	2.20	KALAMAZOO, Mich.	Municipal Airport	Fireside 9-2669	1.00
CHARLESTON, W. Va.	Kanawha County	Dickens 3-9418	1.10	KOKOMO, Ind.	Municipal Airport	GLadstone 7-5591	1.50
CHICAGO, Ill.	O'Hare Int'l.	Financial 6-9020	2.00	LAFAYETTE, Ind.	Purdue Univ. Airport	Riverside 3-1841	1.00
	39 S. Wabash (TWA)	Financial 6-9020		LIMA, Ohio	Allen County Airport	Capital 5-0075	2.00
	Conrad Hilton Hotel (TWA)	Financial 6-9020		LOGANSPORT, Ind.	Kokomo Municipal Airport	See Kokomo, Ind.	Taxi meter
	120 S. LaSalle St. Bldg.	Financial 6-9020		MANSFIELD, Ohio	Municipal Airport	Lafayette 4-7411	1.25
	(TWA)	Financial 6-9020		MARIETTA, Ohio	Wood County Airport	DRake 5-7731	1.50
	360 N. Michigan Blvd.	Financial 6-9020		MARION, Ind.	Municipal Airport	ORleans 4-6585	Taxi meter
	(TWA)	Financial 6-9020		MARTINSBURG, W. Va.	Martinsburg Airport	267-2901	1.75
				MORGANTOWN, W. Va.	Municipal	LInden 2-3301	.85
CINCINNATI, Ohio	Greater Cincinnati Airport	DUnbar 1-3900	1.50	MUNCIE, Ind.	Johnson Field	ATlas 8-3629	Taxi meter
CLARKSBURG, W. Va.	Benedum	Vlctor 2-3531	1.10	PARKERSBURG, W. Va.	Wood County Airport	HUdson 5-5541	1.50
CLEVELAND, Ohio	Municipal Airport	CLearwater 2-5050	1.35	PERU, Ind.	Kokomo Municipal Airport	See Kokomo, Ind.	Taxi meter
COLUMBUS, Ind.	Bakalar Air Force Base	372-8287	1.50	PITTSBURGH, Pa.	Greater Pittsburgh Airport	SPaulding 1-4938	1.50
COLUMBUS, Ohio	Port Columbus Airport	228-4564	1.50	PORTSMOUTH, Ohio	Scioto County Airport	EL 4-2511	Taxi meter
DANVILLE, Ill.	Vermilion County Airport	Hlckory 6-4727	1.50	PORTSMOUTH, Ohio	Scioto County Airport	Minford, O. SPruce 9-3011	Taxi meter
DAYTON, Ohio	Municipal Airport	222-8684	1.40	RICHMOND, Ind.	Municipal Airport	4-1121	Taxi meter
DETROIT, Mich.	Willow Run Airport	965-0850	1.85	SOUTH BEND, Ind.	St. Joseph County Airport	CEntral 3-5181	1.00
	1-132 General Motors Bldg	965-0850		TERRE HAUTE, Ind.	Hulman Field	Lincoln 6159	1.50
ELKINS, W. Va.	Municipal	635-3220	.90	TOLEDO, Ohio	Toledo Express Airport	243-8211	1.75
ERIE, Pa.	Port Erie Airport	TEmple 8-2034	1.25	WARREN, Ohio	Youngstown Airport	856-5921	1.50
EVANSVILLE, Ind.	Dress Memorial	HArrison 3-7746	1.25	WASHINGTON, D.C.	National	STERling 3-3020	1.35
FAIRMONT, W. Va.	Benedum	365-4760	2.88	WHEELING, W. Va.	Wheeling-Ohio Co.	CRestview 7-1717	1.75
				YOUNGSTOWN, Ohio	Municipal Airport	545-2511	1.50
				ZANESVILLE, Ohio	Municipal Airport	GLadstone 2-7561	1.50

Ground fare based on airport limousine only and includes Federal Tax. Taxi fares slightly higher. All fares shown are to downtown area or specific hotels. *Each additional passenger .50.

Chicago Helicopter Airways scheduled service between Loop, Winnetka, Gary and O'Hare and Midway Airports.

CALL TOLL-FREE NUMBERS IN THESE CITIES FOR RESERVATIONS ON LAKE CENTRAL FLIGHTS FROM NEARBY AIRPORTS

CITY	TELEPHONE	AIRPORT AT	CITY	TELEPHONE	AIRPORT AT
ANN ARBOR, Mich.	Enterprise 7299	Willow Run	NEW CASTLE, Pa.	Zenith 0174	Youngstown, Ohio
BENTON HARBOR, Mich.	Enterprise 7667	South Bend, Ind.	NILES, Michigan	Enterprise 7667	South Bend, Ind.
CHAMPAIGN, Ill.	Enterprise 3387	Danville, Ill.	ST. JOSEPH, Mich.	Enterprise 7667	South Bend, Ind.
ELKHART, Ind.	Enterprise 7667	South Bend, Ind.	SHARON, Pa.	Zenith 0174	Youngstown, Ohio
LOUISVILLE, Ky.	587-8140	Indianapolis, Ind.	SPRINGFIELD, Ohio	325-7741	Dayton, Ohio

CONDENSED SCHEDULES

CINCINNATI—INDIANAPOLIS—SOUTH BEND—GRAND RAPIDS

Flight Number	66	620	522	534	36	Flight Number	353	35	457	265
Exceptions	Sa Only	* Ex Sa Su	Ex Sa Note 1	Ex Sa	* Ex Sa	Exceptions	Ex Su	Ex Su	Ex Sa Su	Ex Sa
						DC-3				
CINCINNATI	EST Lv 8 10	8 10	1 10	6 00		GRAND RAPIDS	EST Lv	6 20	1 15	5 25
INDIANAPOLIS	EST Ar 8 48	9 58	1 58	6 48	7 24	KALAMAZOO	EST Lv	6 51	2 03	5 56
INDIANAPOLIS	EST Lv	9 15	2 15		8 00	SOUTH BEND	EST Lv	7 25	2 41	6 30
KOKOMO	CDT Ar	9 46				KOKOMO	CDT Ar		2 45	
LOGANSPORT/PERU	CDT Lv	9 50				LOGANSPORT/PERU	CDT Lv		3 15	
SOUTH BEND	EST Ar	10 29	3 16		8 51	INDIANAPOLIS	EST Ar	8 14		7 29
KALAMAZOO	EST Ar		3 47		9 22	INDIANAPOLIS	EST Lv	7 30		7 55
GRAND RAPIDS	EST Ar	11 11	4 16		9 52	CINCINNATI	EST Ar	8 16		8 41

* From Columbus, O. Note 1: Originates Indianapolis Sunday

CHARLESTON/CINCINNATI/COLUMBUS TO WASHINGTON/BALTIMORE

Flight Number	541	661	475	557	Flight Number	422	474	467	418	
Exceptions	Ex Su	Ex Su	Ex Su	Ex Sa	Exceptions	Ex Su	Ex Su	* Ex Su	Ex Sa	
Additional Stops	1	1	1	1	Additional Stops	1	1	1	1	
CHARLESTON, W. VA.	EDT Lv		4 20		BALTIMORE	EDT Lv	7 55	11 05	2 15	5 30
CINCINNATI	EST Lv	7 00		4 00	WASHINGTON, D.C.	EDT Lv	8 50	11 45	3 05	6 15
PARKERSBURG/MARIETTA	EDT Lv	9 35		6 40	WHEELING	EDT Lv			5 15	
CLARKSBURG/FAIRMONT, W. VA.	EDT Lv	10 16		7 20	COLUMBUS, O.	EST Ar			5 11	
MARTINSBURG	EDT Lv	11 12			MARTINSBURG	EDT Ar	9 27	12 22		
COLUMBUS, O.	EST Lv		11 05		CLARKSBURG/FAIRMONT, W. VA.	EDT Ar	10 30	1 40		7 35
WHEELING	EDT Lv		1 00		PARKERSBURG/MARIETTA	EDT Ar	11 13			8 18
WASHINGTON, D.C.	EDT Ar	11 45	2 44	7 03	CINCINNATI	EST Ar	11 50			8 55
BALTIMORE	EDT Ar		3 21	7 41	CHARLESTON, W. VA.	EDT Ar		2 35		

Note: Flights arrive Washington 10-20 minutes earlier than indicated departure times. * Baltimore-Washington Sunday Only.

CINCINNATI/INDIANAPOLIS/DAYTON/COLUMBUS TO DETROIT

Flight Number	51	61	521	53	63	55	525	57	Flight Number	554	52	54	64	518	56	58
Exceptions	Ex Sa Su	Ex Sa Su	Ex Sa	Ex Sa Su	Su Only	Ex Sa	Ex Sa	Ex Sa	Exceptions	Ex Su	Ex Sa Su	Ex Sa Su Tu	Tu Only	Ex Sa	Ex Sa	
									DC-3							
CINCINNATI	EST Lv 7 30		8 35		3 25	5 00	5 30	8 05	DETROIT	EST Lv 8 30	9 30	12 00	12 00	2 40	6 00	7 15
INDIANAPOLIS	EST Lv			3 15					TOLEDO	EST Lv 9 03		12 33	12 33	3 13		7 48
DAYTON	EST Lv 8 10		9 30	4 10	4 10			8 44	FINDLAY	EST Lv 9 30						
COLUMBUS, O.	EST Lv	7 45				5 55	6 12	9 15	LIMA	EST Lv	10 25					
LIMA	EST Lv								COLUMBUS, O.	EST Ar	10 08	1 17	1 17	4 05	6 56	9 11
FINDLAY	EST Lv		10 13				7 12		DAYTON	EST Ar		2 09				
TOLEDO	EST Lv	8 38	10 39	5 03	5 03				INDIANAPOLIS	EST Ar						
DETROIT	EST Ar 9 08	9 02	11 05	5 27	5 27	6 50	7 38		CINCINNATI	EST Ar	10 45	11 15	1 53	4 45	7 33	9 47

INDIANAPOLIS—DAYTON—COLUMBUS—AKRON—YOUNGSTOWN—BUFFALO

Flight Number	759	35	535	53	37	81	57	569	Flight Number	66	620	30	54	758	36	836	82
Exceptions	Ex Su	Ex Sa Su	Sa Only	Ex Sa Su	Ex Sa	Ex Sa Su Mo	Ex Sa	Ex Sa	Exceptions	Sa Only	Ex Sa *	Ex Su	Ex Sa Su Tu	Ex Sa	Ex Sa Only	Ex Sa Su Mo	
INDIANAPOLIS	EST Lv	8 40	8 40	3 15	4 00			8 05	BUFFALO	EDT Lv		7 00		4 10	4 05		
DAYTON	EST Lv	9 30	9 35	4 10	4 51	3 24	8 44	9 00	ERIE	EDT Lv		7 44	from Toledo	4 55	4 54		
COLUMBUS	EST Lv	8 35	10 10	10 20	5 35	4 03	9 15	9 45	YOUNGSTOWN	EDT Lv		8 18		5 30	5 31		
AKRON	EDT Ar	10 21	11 48	12 06	to	7 13	5 41	11 31	AKRON	EDT Lv		7 15	8 48	2 10	6 00	6 00	7 09
YOUNGSTOWN	EDT Ar		12 17	12 36	Toledo	7 43			COLUMBUS	EST Ar	7 10	6 59	8 24	1 54	5 36	5 44	6 45
ERIE	EDT Ar		12 50	1 09	Detroit	8 16			DAYTON	EST Ar		9 05	1 25	2 44	6 30	6 39	7 25
BUFFALO	EDT Ar	1 33	1 55			9 00			INDIANAPOLIS	EST Ar	8 48	8 58	9 59	2 09	7 24	7 37	

L—Departure * Via Cincinnati

CINCINNATI—DAYTON—COLUMBUS—AKRON/CANTON—CLEVELAND

Flight Number	663	759	677	81	467	569	Flight Number	66	620	661	758	699	82	768
Exceptions	Ex Sa Su	Ex Su	Ex Sa	Ex Sa Su Mo	Ex Sa	Ex Sa	Exceptions	Sa Only	Ex Sa	Ex Sa Su	Ex Su	Ex Sa	Ex Sa Su Mo	Ex Sa
							DC-3							
CINCINNATI	EST Lv		7 35		2 45		CLEVELAND	EDT Lv		10 45	1 40	2 45	6 40	8 15
DAYTON	EST Lv				3 24		MANSFIELD	EST Lv		10 18			7 48	
COLUMBUS, O.	EST Lv	8 00	8 35	3 25	4 03	5 30	AKRON	EDT Lv	7 10	7 10	10 48	2 05	6 55	A8 18
AKRON	EDT Lv		10 26		5 49		DAYTON	EST Lv			2 50		7 34	
MANSFIELD	EST Lv	8 36		4 01			CINCINNATI	EST Ar	7 52	8 01	3 23		8 05	
CLEVELAND	EDT Ar	10 05	10 50	5 30	6 10	7 20								

ONE WAY PASSENGER FARES

BETWEEN	Akron-Canton	Baltimore	Bloomington	Buffalo	Charleston	Chicago	Cincinnati	Clarksburg	Cleveland	Columbus, Ind.	Columbus, Ohio	Danville	Dayton	Detroit	Elkins	Erie	Evansville	Findlay	Grand Rapids	Indianapolis	
BALTIMORE, Md.	24.55																				
BLOOMINGTON, Ind.	24.90	43.00																			
BUFFALO, N. Y.	16.35	29.00	41.00																		
CHARLESTON, W. Va.	23.00	23.50	36.00	30.45																	
CHICAGO, Ill.	32.00	43.70	14.25	48.00	47.00																
CINCINNATI, Ohio	18.60	34.00	11.00	31.70	29.00	21.50															
CLARKSBURG, W. Va.	20.00	18.00	29.00	27.00	11.00	41.00	22.00														
CLEVELAND, Ohio	6.00	25.00	24.90	16.35	25.00	32.00	18.60	21.00													
COLUMBUS, Ind.	24.00	41.00	6.00	39.00	34.00	20.00	9.00	26.00	25.00												
COLUMBUS, Ohio	10.25	27.35	20.00	24.00	22.40	24.60	11.90	18.00	11.00	17.00											
DANVILLE, Ill.	32.00	51.00	11.00	45.00	43.00	12.00	18.00	36.00	33.00	13.00	25.00										
DAYTON, Ohio	14.80	32.10	15.00	27.85	27.00	19.75	7.10	24.00	14.80	13.00	8.05	20.00									
DETROIT, Mich.	12.60	32.10	26.00	27.00	32.00	30.00	19.75	28.00	10.40	25.00	15.35	31.00	16.05								
ELKINS, W. Va.	22.00	18.00	31.00	29.00	11.00	43.00	24.00	6.00	23.00	29.00	21.00	39.00	26.00	31.00							
ERIE, Pa.	11.00	26.00	35.00	9.70	25.00	41.00	25.30	20.00	13.00	32.00	19.00	40.00	24.00	20.00							
EVANSVILLE, Ind.	29.40	46.60	14.00	43.00	41.00	21.80	16.00	34.00	31.40	17.00	22.70	45.00	19.20	31.00	22.00						
FINDLAY, Ohio	17.00	36.00	21.00	30.00	33.00	24.00	15.00	30.00	14.00	20.00	15.00	26.00	10.00	10.00	31.00	23.00	27.00				
GRAND RAPIDS, Mich.	23.70	43.25	24.00	30.50	37.70	28.00	26.55	37.00	21.55	27.00	26.00	29.00	23.00	14.40	37.00	30.00	32.00	16.00			
INDIANAPOLIS, Ind.	21.00	39.75	7.00	34.05	35.00	14.25	10.55	29.00	21.00	10.00	15.60	12.00	10.85	20.95	31.00	32.00	13.65	17.00	21.00		
JACKSON, Mich.	18.00	37.00	28.00	30.00	35.00	30.00	21.00	31.00	15.00	26.00	16.00	11.00	34.00	24.00	33.00	11.00	9.00			24.00	
KALAMAZOO, Mich.	28.00	49.00	21.00	45.00	43.00	24.00	23.35	39.00	28.00	24.00	26.00	23.00	20.00	41.00	35.00	29.00	19.00	7.00	17.00		
KOKOMO, Ind.	24.00	43.00	11.00	38.00	38.00	14.00	13.00	31.00	21.00	14.00	19.00	16.00	14.50	19.00	34.00	30.00	19.00	13.00	17.00	8.00	
LAFAYETTE, Ind.	28.00	43.70	11.00	41.00	40.00	11.00	15.00	33.00	25.00	15.00	21.00	16.00	22.00	36.00	34.00	19.00	17.00	20.00	8.00		
LIMA, Ohio	17.00	36.00	18.00	30.00	31.00	22.00	13.00	27.00	14.00	17.00	13.00	8.00	11.00	29.00	23.00	25.00	6.00	18.00	15.00		
MANSFIELD, Ohio	10.00	28.00	24.00	25.00	25.00	29.00	16.00	21.00	7.00	21.00	8.00	29.00	12.00	13.00	23.00	16.00	29.00	12.00	19.00	21.00	
MARION, Ind.	23.00	43.00	12.00	36.00	37.00	16.00	12.00	30.00	20.00	15.00	19.00	17.00	14.00	17.00							